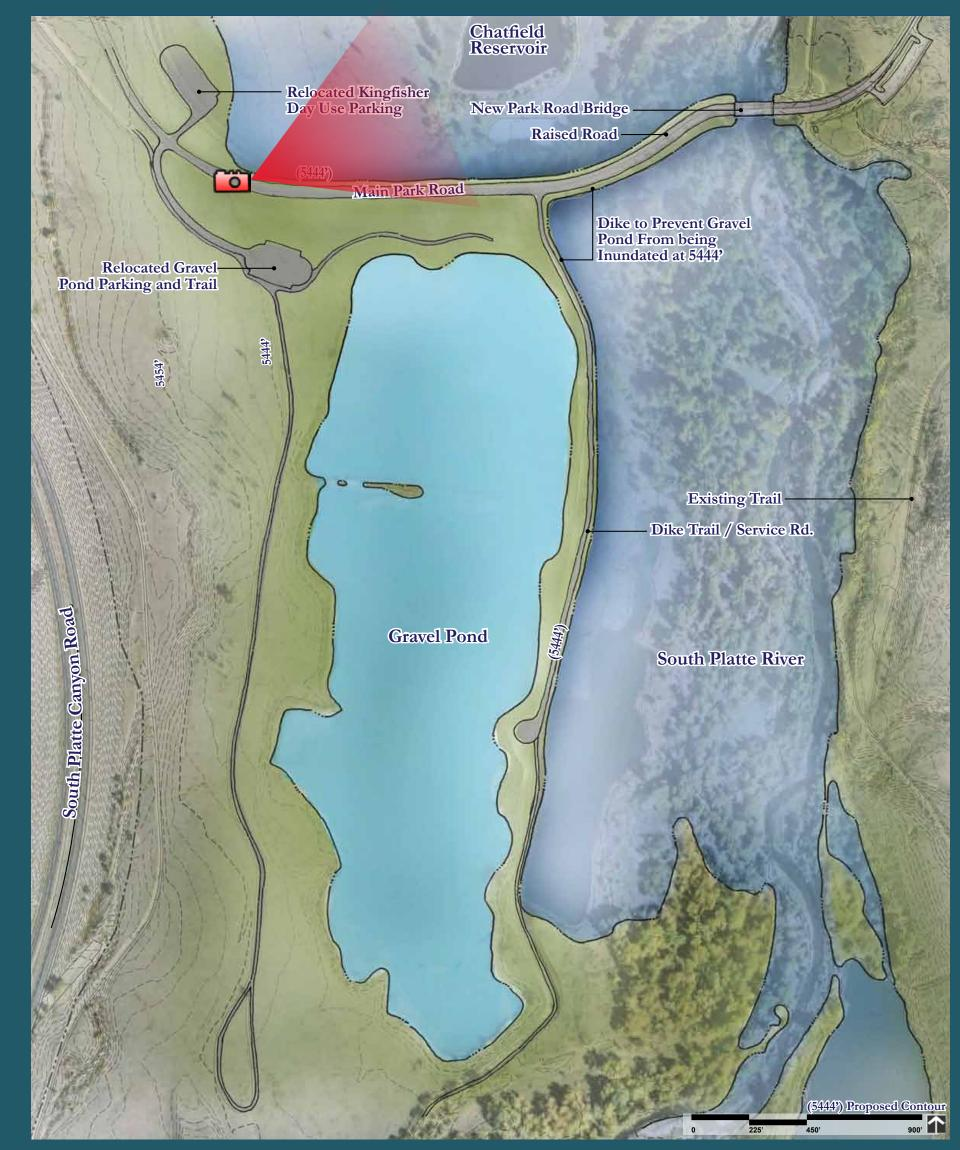


Post Reallocation - Water Level at 5432': Simulation depicts tree clearing up to 5439' and conceptual mitigation approximately 5 years after implementation.




Modification Plan



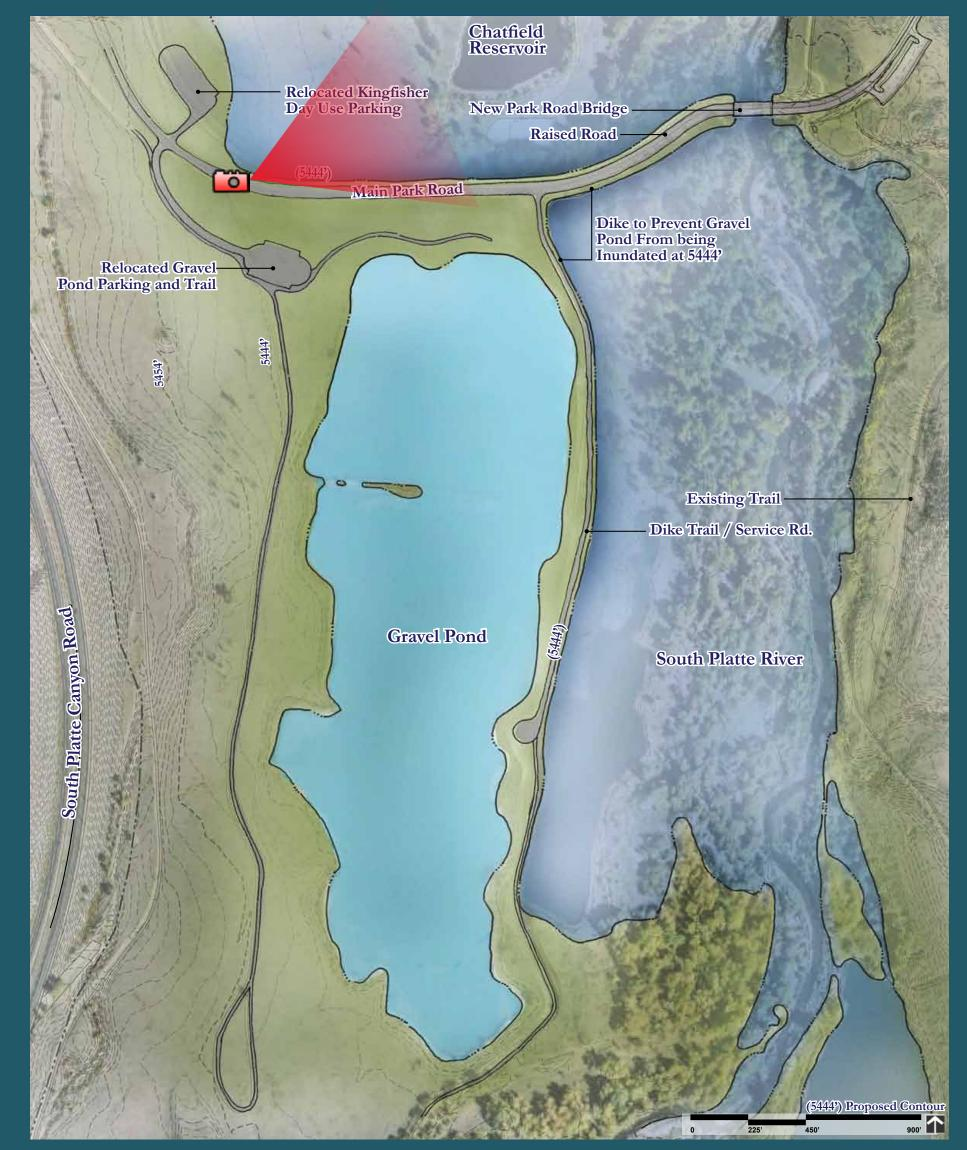
Existing Conditions: View from the Park Road looking towards the reservoir in the Kingfisher Area







Post Reallocation - Water Level at 5444': Simulation depicts tree clearing up to 5439' and conceptual mitigation approximately 5 years after implementation.



Modification Plan



Existing Conditions: View from the Park Road looking towards the reservoir in the Kingfisher Area



